

CNE stands for the culture and nature event. The event took place on March 22, 2025 in Gemert. More information about CNE can be found at: www.cultuurennatuurevent.nl

With this event and these caches we want to show everyone all the beauty that Gemert and surroundings have to offer in terms of culture and nature. We wish you as an organization a lot of fun with these caches!

BvVeen, Tedonus, Pc Queen, Flash! en TeamThoroCatchers

# [CNE25] The Mortar in Detail


De Mortel is a church village in the municipality of Gemert-Bakel in the Dutch province of North Brabant. On January 1, 2023, the village had 1,695 inhabitants.

As in many Brabant villages, the church dating from 1904 is a defining feature of De Mortel. Along the main road is a statue of the Mortel pig farmer. This statue is one of the many creations by Gemert artist Toon Grassens. The built-up area is announced by a sign with the motto 'De Mortel een (h)echt dorp' (De Mortel, a real village).

Many activities take place on the village meadow with an octagonal kiosk on it. De Mortel is surrounded by an agricultural cultural landscape with forests, fields and stream valleys. There are numerous cycling and hiking trails. The 'Mortels ommetje' is a cycling route through the village and the countryside.

In the forests of De Mortel on the Hemelsbleekweg there is a 128-meter-high KPN tower. Also called the Wortel

How well do you pay attention to details? Link the right photo to the right waypoint and calculate where the cache is.



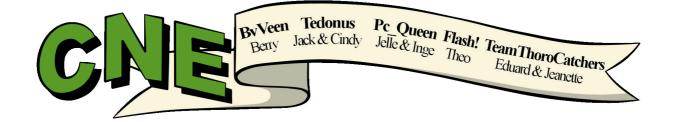
N 51° 3A.BCD E 005° 4E.FGH

Permission for placing this cache has been granted by the municipality of Gemert-Bakel. Our thanks for this.



#### This cache is part of a larger series

For a complete list of the rest of these caches we would like to refer you to <u>www.cultuurennatuurevent.nl/listings2025</u>



### **Additional Waypoints**

	Prefix Lo	ookup	Name
•	01		Waypoint 1 (Virtual Stage)
Note:	Zoek de juiste foto. A=		
•	02		Waypoint 2 (Virtual Stage)
Note:	Zoek de jui	iste foto. I	3=
•	03		Waypoint 3 (Virtual Stage)
Note:	Zoek de juiste foto. C=		
•	04		Waypoint 4 (Virtual Stage)
Note:	Zoek de juiste foto. D=		
•	05		Waypoint 5 (Virtual Stage)
Note:	Zoek de jui	iste foto. I	=
•	06		Waypoint 6 (Virtual Stage)
Note:	Zoek de jui	iste foto. I	=
•	07		Waypoint 7 (Virtual Stage)
Note:	Zoek de juiste foto. G=		
•	08		Waypoint 8 (Virtual Stage)
Note:	Zoek de juiste foto. H=		
10 Ka	FN FI	N	Final (Final Location)
Note:	N 51° 3A.BCD E 005° 4E.FGH		
•• P	P0 P0	0	Parking (Parking Area)
Note:			

Coordinate N 51° 32.440 E 005° 42.522 N 51° 32.462 E 005° 42.512 N 51° 32.499 E 005° 42.477 N 51° 32.474 E 005° 42.581 N 51° 32.436 E 005° 42.656 N 51° 32.398 E 005° 42.605 N 51° 32.393 E 005° 42.552 N 51° 32.393 E 005° 42.552

## **Cache Attributes**

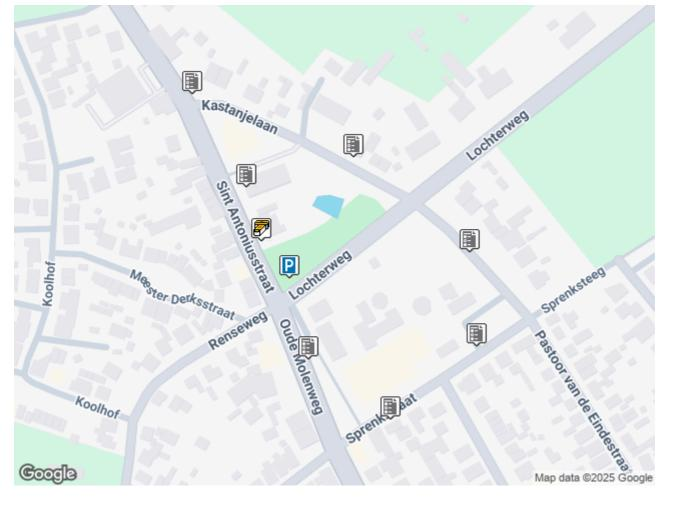


#### What are Attributes?

Not recommended at night, Not available 24/7, Recommended for tourists, Parking nearby, Stroller accessible, Recommended for kids, 1 km–10 km hike

### Logs

**Overview Map** [ <u>640x480</u> | <u>320x240</u> ]



Page Generated On 02/16/2025 14:56:17

Copyright © 2000-2025 <u>Groundspeak Inc.</u> All Rights Reserved. Designated trademarks and brands are the property of their respective owners. Use of this Web site constitutes acceptance of the <u>Groundspeak Terms of Use</u>.